


APPENDIX 1

Drawings







PORTLAOISE TRIOGUE WAY Portlaoise People's Park to the Linear Park Part VIII Drawings

LAOIS COUNTY COUNCIL COMHAIRLE CHONTAE LAOISE

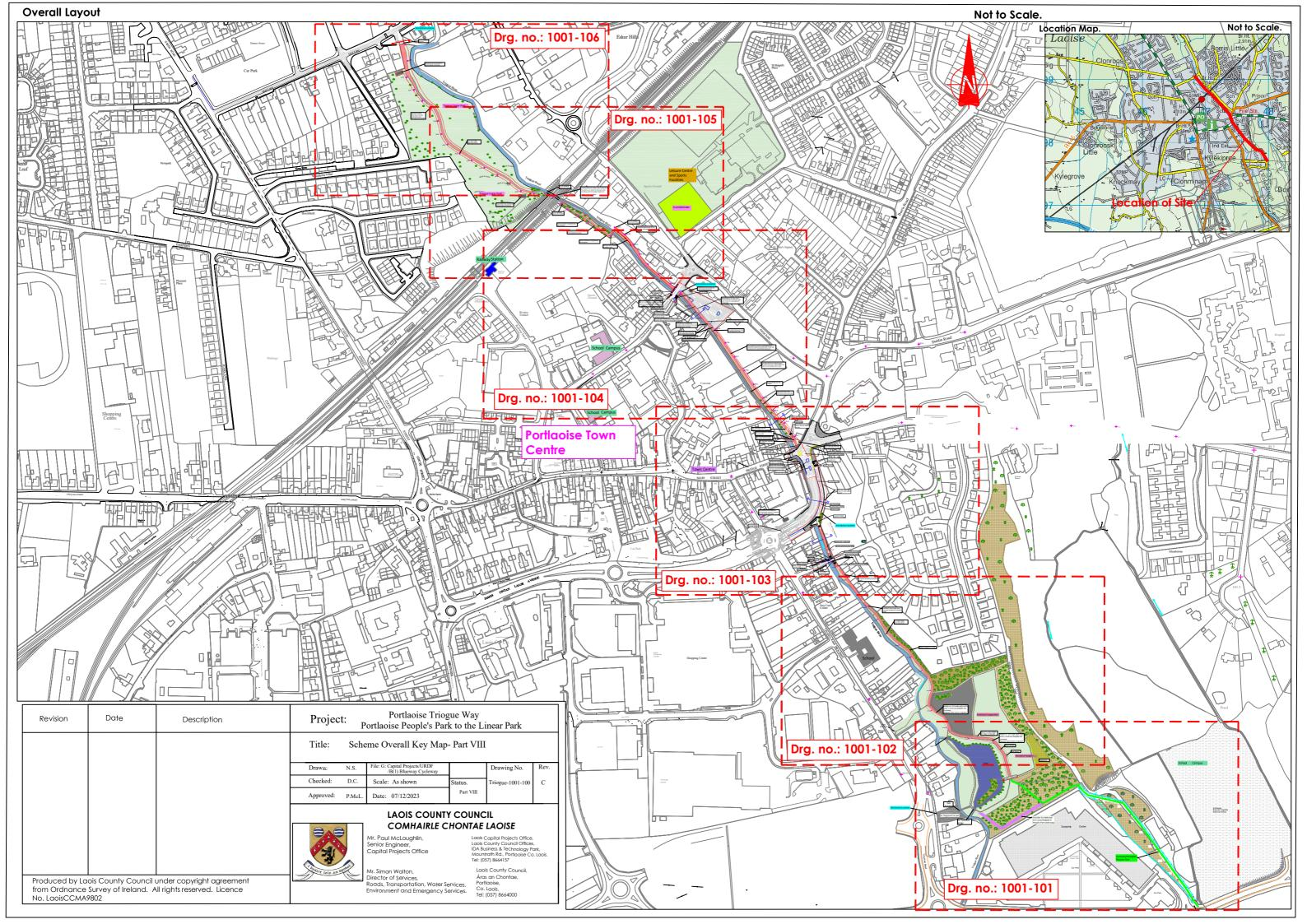
Mr. Paul McLoughlin, Senior Engineer, Roads, Transportation & Capital Projects. Áras an Chontae, Portlaoise, Co. Laois (057) 8664000

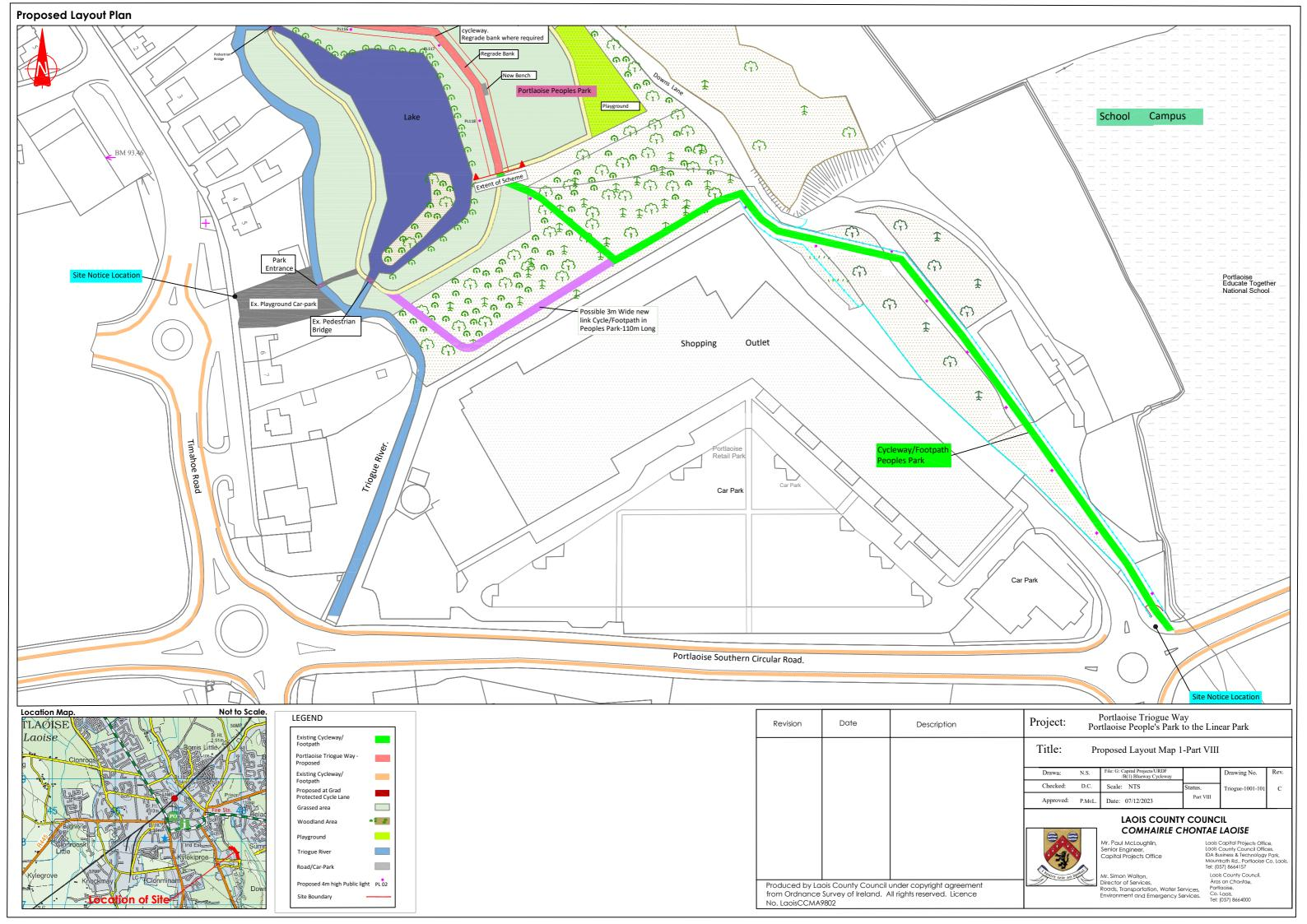
Mr. Simon Walton,
Director of Services,
Roads, Transportation, Environment,
Water Services & Emergency Services.

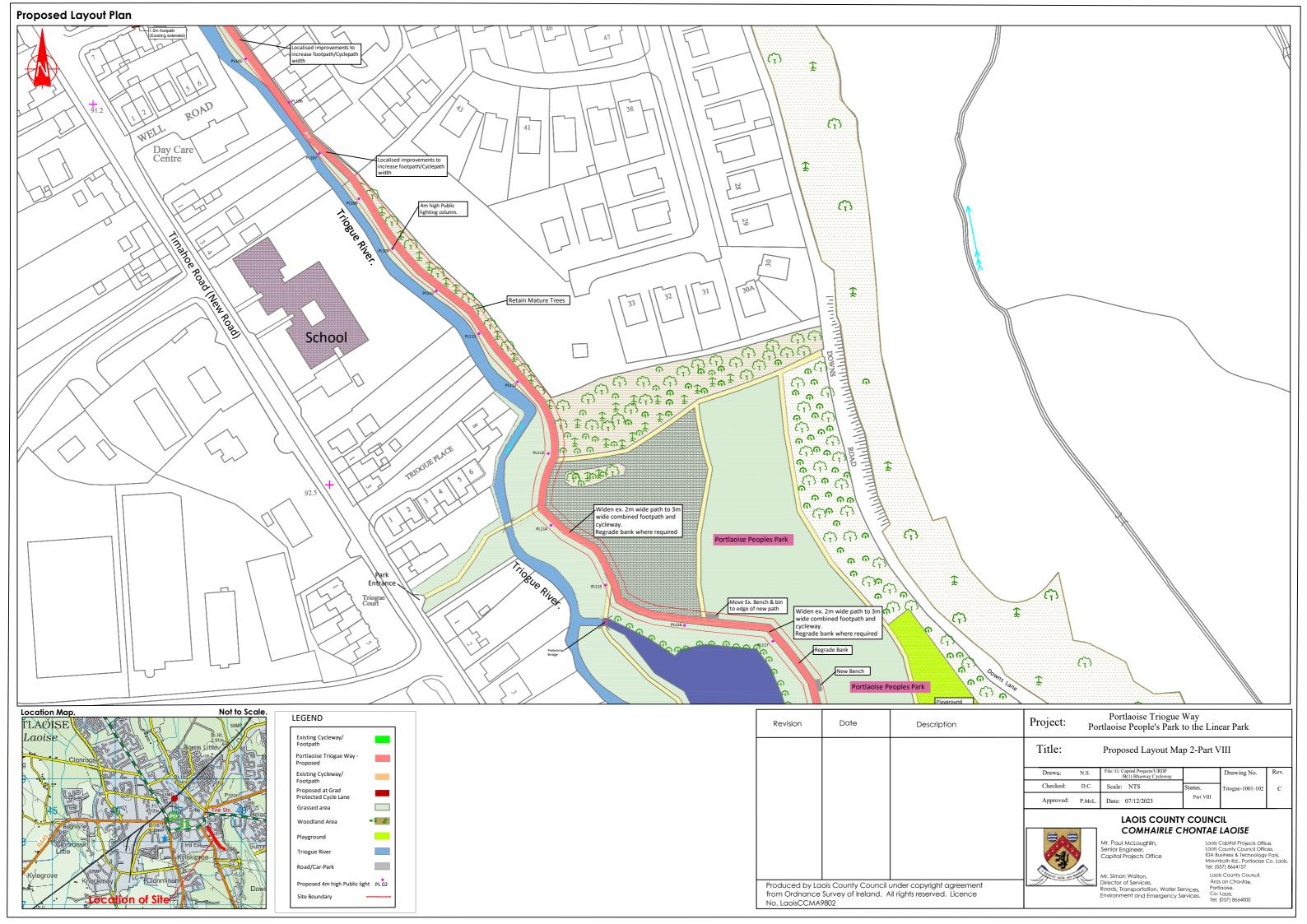
PORTLAOISE TRIOGUE WAY

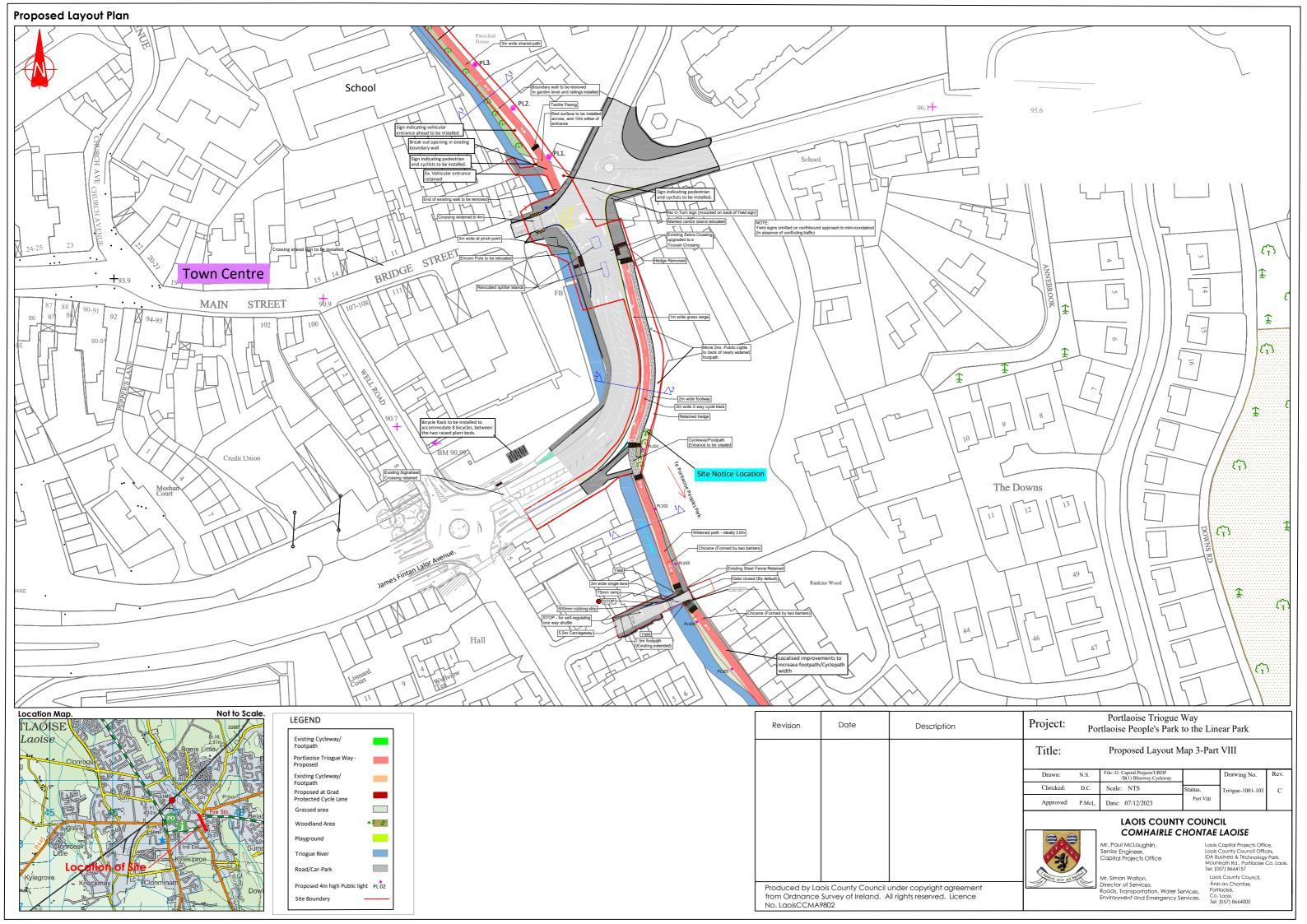
Drawing Schedule

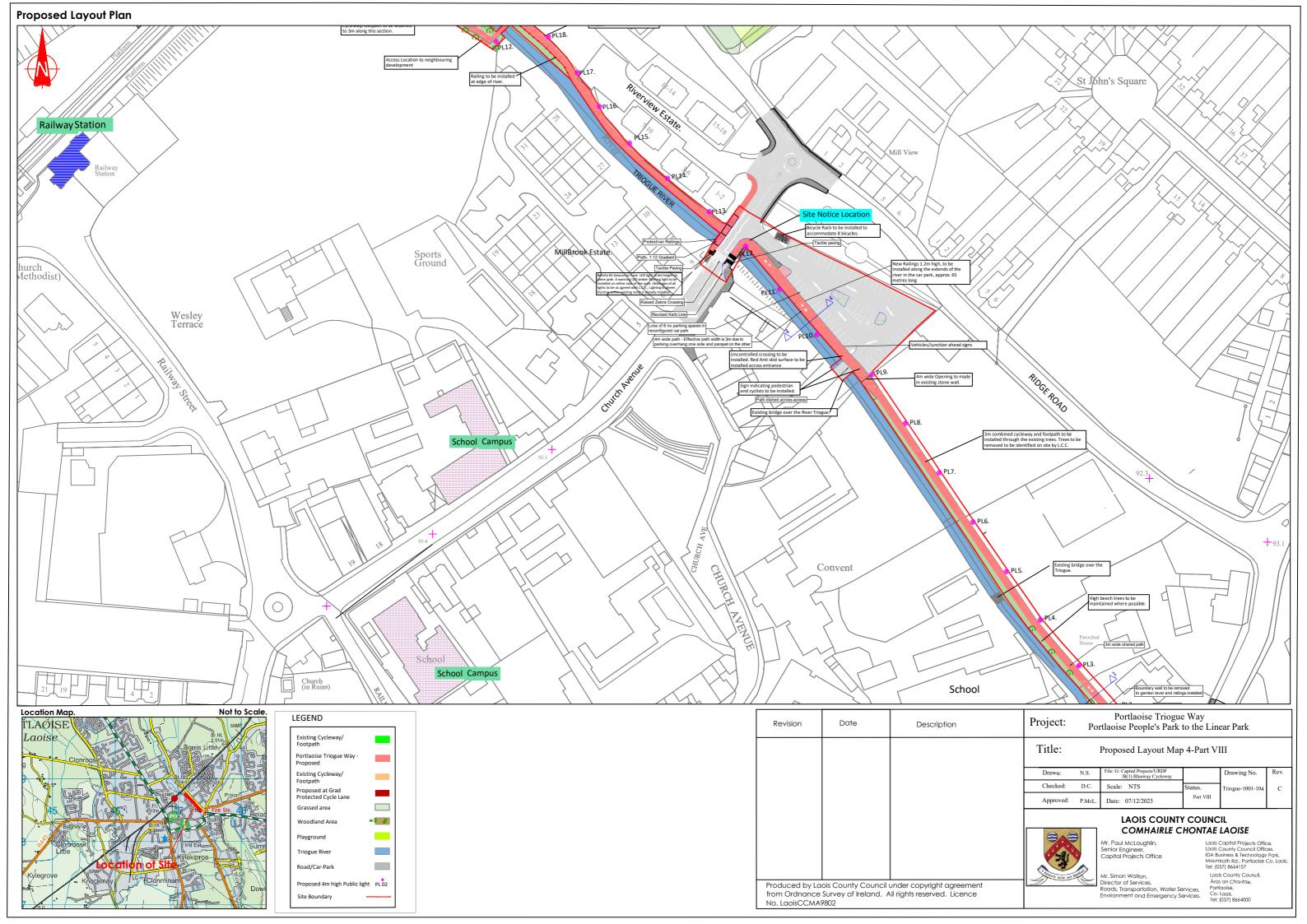
Drawing No.	Drawing Title		
Triogue-1001-100	Scheme Overall Key Map		
Triogue-1001-101	Proposed Layout Map 1		
Triogue-1001-102	Proposed Layout Map 2		
Triogue-1001-103	Proposed Layout Map 3		
Triogue-1001-104	Proposed Layout Map 4		
Triogue-1001-105	Proposed Layout Map 5		
Triogue-1001-106	Proposed Layout Map 6		
Triogue-1001-107	Proposed Cross Sections		
Triogue-1001-201	Scheme Location Map		
Triogue-1001-202	Site Location Map		

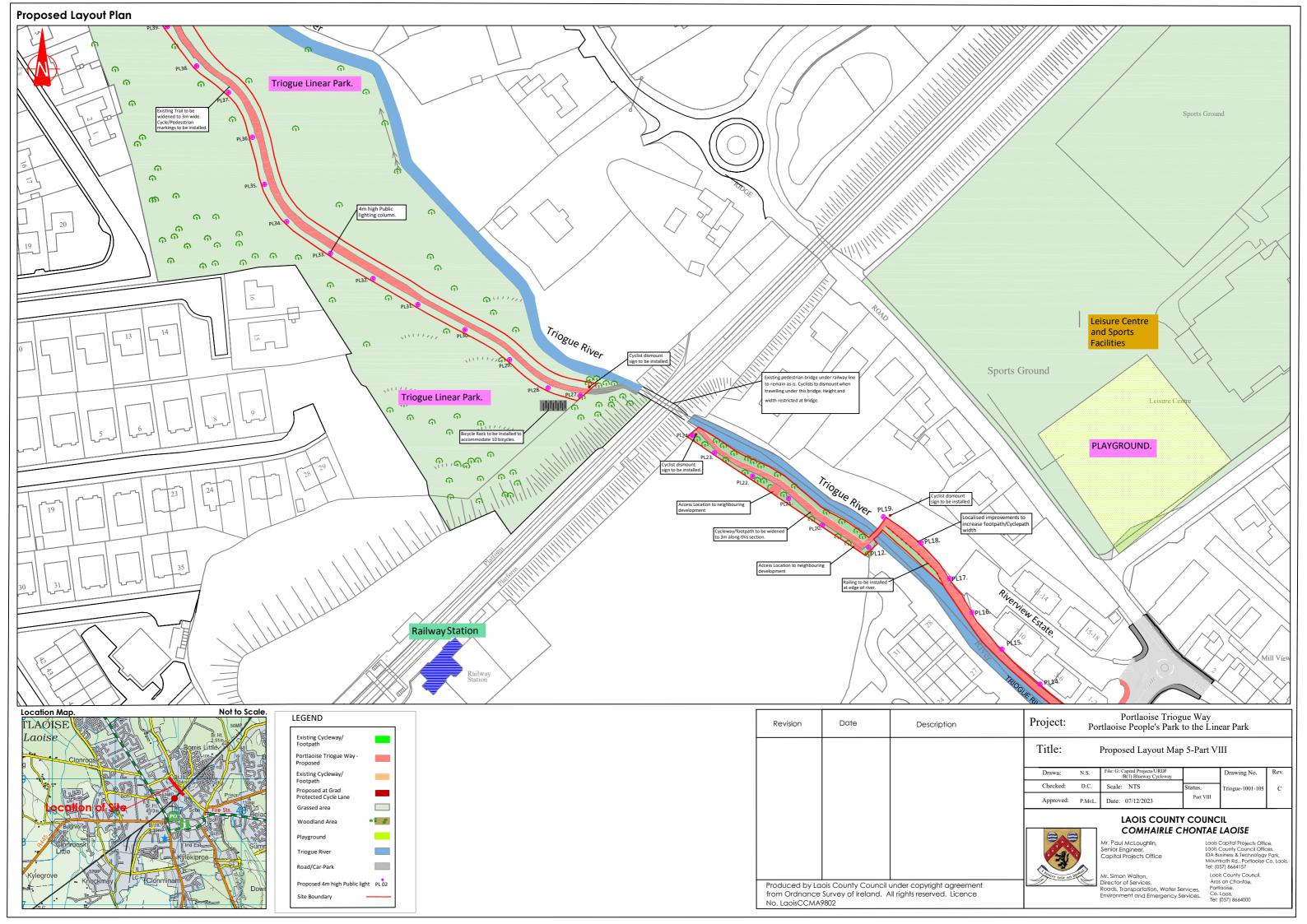


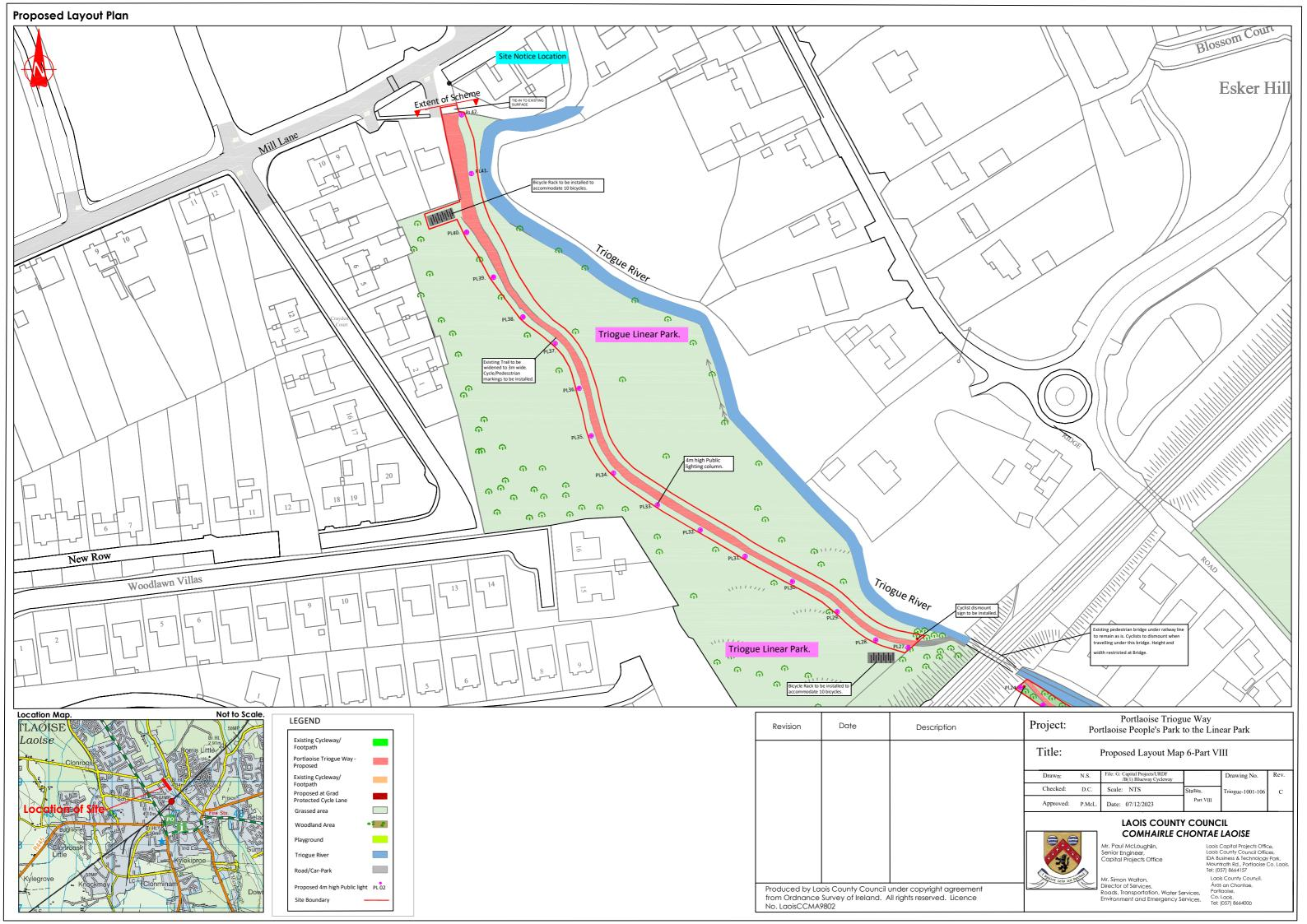


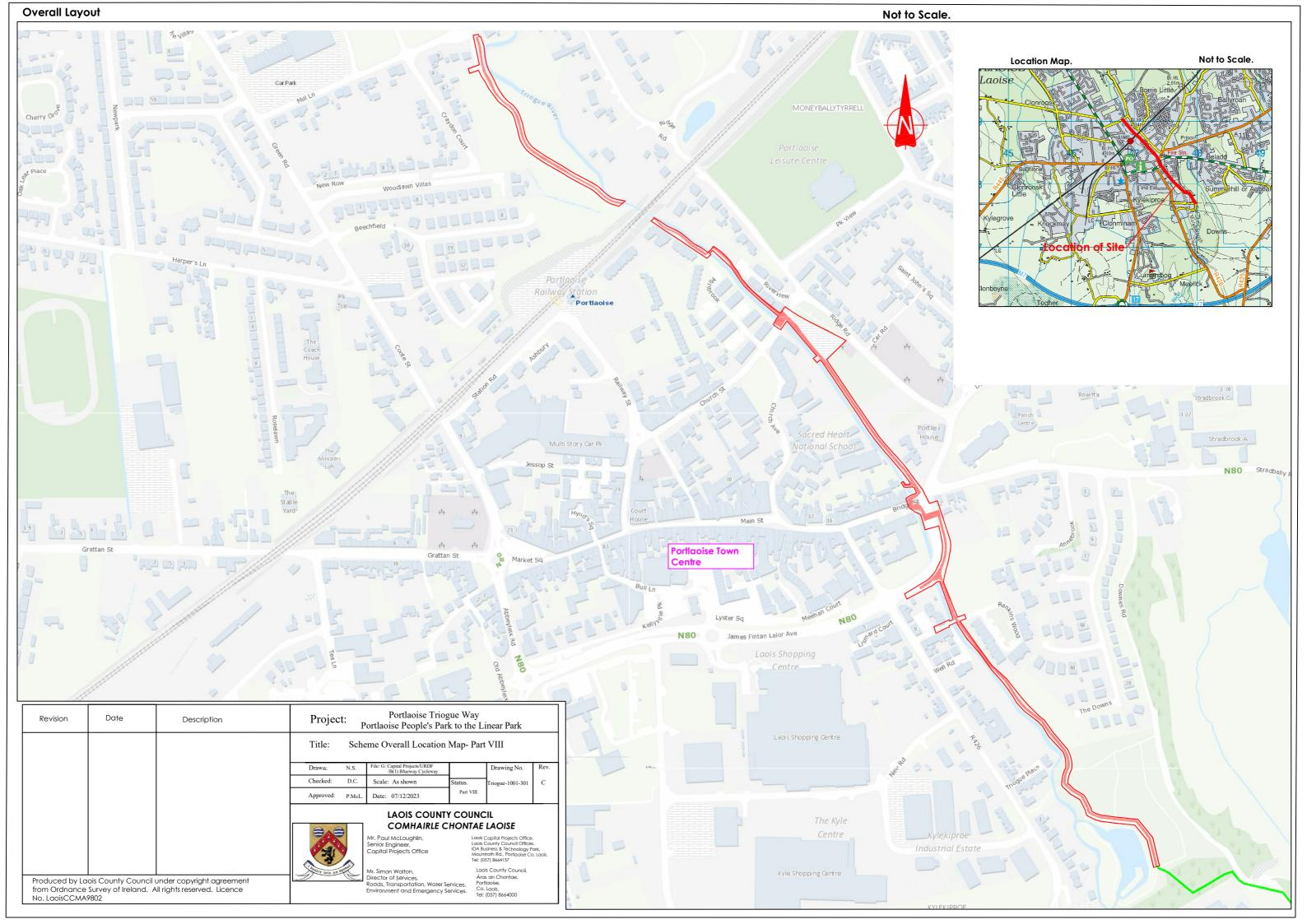














Produced by Laois County Council under copyright agreement from Ordnance Survey of Ireland. All rights reserved. Licence No. LaoisCCMA9802

Legend:

Site Extents Outlined in Red

COMHAIRLE CHONTAE LAOISE

Mr. Paul McLoughlin, Senior Engineer, Capital Projects Office

Laois Capital Projects Office, Laois County Council Offices, IDA Business & Technology Park, Mountrath Rd., Portlaoise Co., Laois. R32 WKED (057) 8664157

Mr. Simon Walton,
Director of Services,
Roads, Transportation, Water Services,
Environment and Emergency Services.

(057) 8664000

Project: Portlaoise Triogue Way

Site Location Map

11110.	2 Locumon Map			
Drawn: N.Sweeney.	File: G:/Capitalprojects/URDF/ Blueway	Project No.	Drawing No.	Rev
Checked: D.Coss.	Scale: 1:5,000 @A3		Triogue-1001-202	0
Approved: P.McLoughlin	Date: 07/12/2023		Status. Part VIII	

